The Communauté de Communes Pays de Rouffach, Vignobles et Châteaux invites you to enjoy the countryside around the Âme du Vignoble, to renew your resources and find tranquillity and

We've devised and marked out eight

two hours (depending on how fast you

walk and how long you spend reading the

walks taking from an hour and a half to

The Grand Cru Steinert walk



to the north.

The Stations of

the Cross walk



After walking for fifteen minutes you have a remarkable view overlooking the Alsace plain. There is a wealth of panoramic views: a direct view over Pfaffenheim, a more oblique view of the church of Rouffach and the string of wine growing

Start: Place de la Mairie at Pfaffenheim

Length: 3,3 km - Duration: 1 h 40

Signposted circuit

Elevation gain: 109 m

lesson in geology. The highly educational information panels are illustrated with extracts from the geological strata. You will also enjoy views of the landscape on this walk. Starting off in a pleasant stretch of undergrowth, the walk continues into a beautiful amphitheatre where wooded mountains surround fields and vineyards.

Osenbach

vineyard

The Bildstoeckle

The Bildstoeckle vineyard overlooking

Obermorschwihr offers a triple view

look southwards in the direction of

Notre-Dame du Schauenberg to see

a uniquely unified perspective from

glacier plain) forest, vineyards and

plain. On the second stretch, look

westwards towards the Abbey of

Marbach and the sandstone cliffs, a

result of the past exploitation of the

left to right of the piedmont (alluvial

to the walker. Along the first stretch,

The path of soils

The Grand Cru Vorbourg walk





superb view of the town and in particular the emblems of its medieval history: the church, the Recollects and the Witches' Tower.

Start: Place de la Mairie at Rouffach

Signposted circuit Elevation gain: 98 m

The wine growing discovery trail





All the way along, the wine growing trail of Office de Tourisme Eguisheim threads its way between the plain, which it somewhat dominates, and the Three Châteaux overlooking the site, ever present landmarks that draw the attention. The

tableau is completed by the more discrete view of the great southern wall of the Château du Hohlandsbourg.

> Start: Mairie car park or Office de Tourisme Length: 3,1 km - Duration: 1 h 30



Signposted circuit

Elevation gain: 60 m VozerAlmskorken

The Rose garden \$ the Grand Cru Hatschbourg



Eguisheim





Hatschbourg walk gives you a dominating panoramic view southwards. As you enjoy the landscape vou come to a viewpoint indicator about halfway along the walk. While you are enjoying the special charm of the view of

the medieval town

of Gueberschwihr, the sandstone cliffs and Notre-Dame du Schauenberg, your eyes are drawn southwards to the dry hills of Strangenberg.

Start: Salle du Hatschbourg car park at Voegtlinshoffen (Roseraie) / Place de la Mairie at Hattstatt (Grand Cru) Length: 3,1 km (Grand Cru) / 1,1 km (Roseraie) Duration: 1 h 30 (Grand Cru)

> Signposted circuit Elevation gain: 64 m

the Alps. As you walk, the balcony overlooking Rouffach offers a

Length: 3,8 km - Duration: 2 h

Rouffach

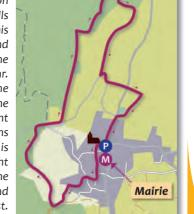
The Grand Cru







is a series of specific information panels on the biodiversity of the hills and piedmont wine growing. On this discovery walk, you will first find yourself in alleys that are typical of the medieval richness of Gueberschwihr. Little by little, walking along the outskirts of the forest, you arrive at the vineyard. On arriving at the viewpoint indicator, the landscape really opens out, inviting contemplation. There is an extensive view of the plain, straight away inviting you to gaze into the distance, especially to Kaiserstuhl and the Black Forest



Start: Place de la Mairie at Gueberschwihr Length: 4 km - Duration: 2 h

> Signposted circuit Elevation gain: 121 m

Goldert walk





On the Grand Cru Goldert walk there

quarries. Look northwards along the third stretch, which is strongly structured by the Three Châteaux, and by an ample view over Colmar.

Length: 3,2 km - Duration: 1 h 30

queberschwihr

Signposted circuit

Elevation gain: 51 m

Start: Place de la Mairie at Osenbach

Length: 4,6 km - Duration: 2 h 30

entier des Sols. Signposted circuit

Elevation gain: 120 m

Start: Place de la Mairie at Obermorschwihr

Obermorschwihr

The Westhalten Stations of

the Cross walk highlights the religious heritage, reminding us how much the quest for spirituality is still imprinted with a special relationship to places, their force and their serenity. From station to station, you follow a beautiful vineyard valley with views over to the dry hillsides of Strangenberg on the way up and opening out to the south with a magnificent view of the village in the foreground and the Grand Ballon (the apex of



the Vosges Mountains) in the background.

Start: Place de la Mairie at Westhalten or signposted car parks Length: 3,4 km - Duration: 2 h

Signposted circuit Elevation gain: 148 m

Offices de Tourisme of Eguisheim and Rouffach

22a Grand Rue - 68420 Eguisheim, France tel: 33 (0)3 89 23 40 33 - www.ot-eguisheim.fr

12a Place de la République - 68250 Rouffach, France tel: 33 (0)3 89 78 53 15 - www.ot-rouffach.com

Westhalten

vww.ame-du-vignoble.eu

pleasure.

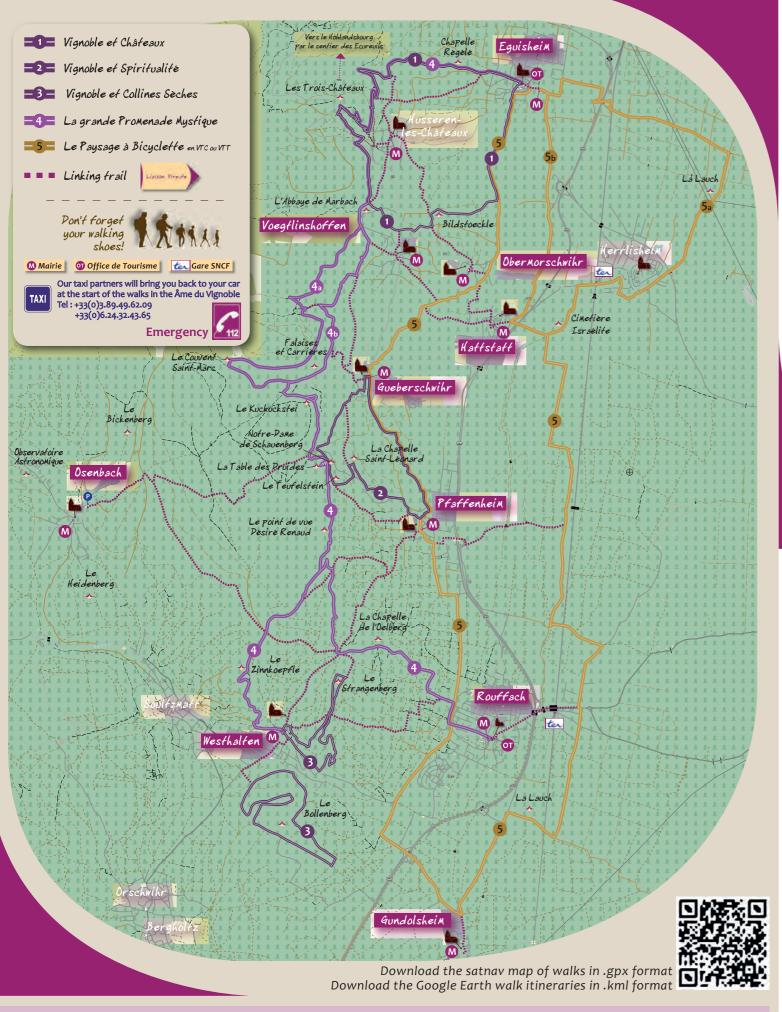
information panels).

Each walk is provided with

biodiversity and geology.

panels for you to find out about

grapevines, wine, our heritage,



The richness of the countryside of the Âme du Vignoble is unique in the Alsace Wine Route.

Thus, apart from the traditional attractive alternation of piedmont between forest, vines and plan, the Âme du Vignoble lands with their châteaux, sandstone cliffs and dry hills, offer a unique landscape tryptych.

The three atmospheres associated with these features harmoniously combine, to the enjoyment of all who pass by.

To round it all off, the cradle of the Âme du Vignoble - a remarkable religious heritage, marked by the Merovingian and medieval epochs - can be seen throughout these landscapes.

The five themed walks have been designed for you to discover these landscapes.

great walks


- Office de Tourisme at Eguisheim

- Place de la Mairie at Westhalten - Place de la Mairie at Rouffach

Length: 15,1 km - Duration: 5 h

You can do partial circuits and take short cuts via linking trails and from villages lying below the circuit.

Signposted circuit Elevation gain: 370 m







The "Grande Promenade Mystique" (The Great Mystical Walk)

et châteaux

The Three Châteaux of the Haut d'Eguisheim have an extraordinary presence in the landscape.

Vignos All the way along the "Vignoble et Châteaux" (Vineyards and Châteaux) walk you can enjoy these treasures from their best angles, close up and from a distance. Once at the summit, you will discover majestic ruins and enjoy the equally majestic views over the plain.













- Place de la Mairie at Voegtlinshoffen Length: 10,5 km - Duration: 3 h 30

You can do partial circuits and take short cuts via linking trails.

Signposted circuit Elevation gain: 370 m

Start: Place de la Mairie at Westhalten

Length: 5.1 km - Duration: 1 h 40 (Strangenberg circuit) Length: 6,9 km - Duration: 2 h 20 (Bollenberg circuit)

You can do partial circuits and take short cuts via linking trails.

Signposted circuit Elevation gain: 140 m













"Vignoble et Collines Sèches" (Vineyard and Dry Hills) includes two walks, the Strangenberg walk and the Bollenberg walk. In both cases, you are led to a remarkable natural area, home to and III.

As well as time
in the inimitae.

Secher several types of orchid, Geranium sanguineum, wild tulips and muscari, and fauna too: hoopoes and green lizards. As well as this rich fauna and flora, you will enjoy taking in the inimitable ambience of the landscape of dry hillside grassland.

- Place de la Mairie at Gueberschwihr - Place de la Mairie at Pfaffenheim

Length: 5,9 km - Duration: 2 h

You can do partial circuits and take short cuts via linking trails.

Signposted circuit Elevation gain: 180 m













Notre-Dame du Schauenberg is perched on the mountainside and stands out remarkably in the landscape. This delightful scene appears from below on the "Vignoble et Spiritualité" (Vineyard and Spirituality) walk, and from the Notre-Dame viewpoint indicator there is a glorious view over the plain and the Kaiserstuhl. Going from the lowest to the highest, you will be surprised to discover the chapel of Saint Leonard, the Teufelstein (devil's stone) and the Pfaffenheim and Gueberschwihr stations of the cross. You can also reach the Druids' Table overlooking Notre-Dame du Schauenberg and experience the ancient power of the

ex Spiritualité

Discovering +'
du Vigno+'
along r
the p! Discovering the countryside around the "Âme du Vignoble" by bike is an enjoyable experience along a circuit offering a view of the vineyard from the plain from alongside the river Lauch or by crossing through the heart of the vineyard halfway between forest and plain.











Start: Place de la Mairie for all the communities on the circuit Length: 31 km - Duration: 3 h

You can do partial circuits and take short cuts via linking trails.

Signposted circuit Elevation gain: 80 m



Circuit reserved for Mountain and hybrid bikes.



Communauté de Communes Pays de

Rouffach, Vignobles



